

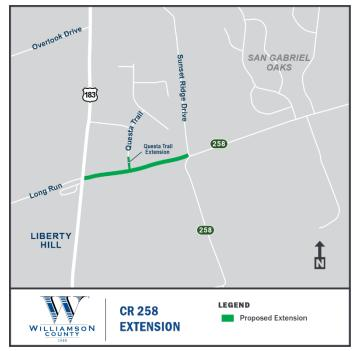
CR 258 EXTENSION

FACT SHEET

April 2022

County Commissioner: Project Limits: Project Schedule: Issues to Be Addressed: Project Engineer:

Commissioner Cynthia Long, Precinct 2 US 183 to Sunset Ridge Drive Design finalization expected spring 2022; Construction expected summer 2022 Lack of capacity and connectivity; safety and mobility American Structurepoint



PROJECT OVERVIEW

Williamson County is planning to extend CR 258 from US 183 to Sunset Ridge Drive to improve safety and mobility. The extension will be constructed as a two-lane roadway with shoulders on either side and will include a connection to Questa Trail.

The Texas Department of Transportation is planning a concurrent project that will add turn lanes along US 183 onto CR 258.

PROJECT PURPOSE

Williamson County and the Liberty Hill area are experiencing tremendous growth and current population projections predict that this growth will continue. It is the County's responsibility to plan for transportation needs in order to keep pace with the increased number of residents and vehicles.

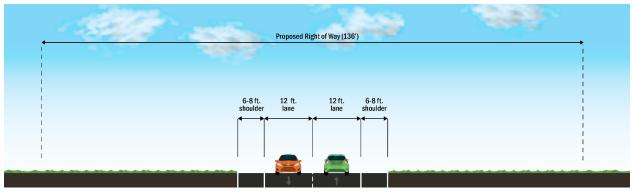
This high level of growth requires extensive planning and development that will improve connectivity and mobility for residents, ultimately protecting their quality of life. Williamson County is providing new travel lanes with the CR 258 extension to keep residents safe, improve connectivity, and accommodate expected future traffic volumes. The Questa Trail extension will facilitate safe neighborhood access and connectivity for the Rancho Santa Fe residents and emergency services.



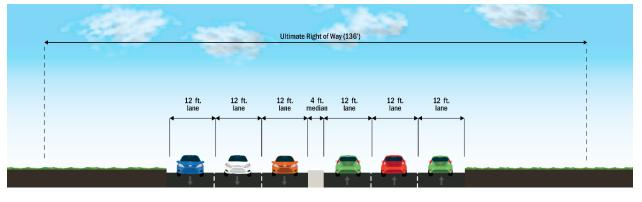
3X Population Growth

The population of Williamson County is estimated to be 1,377,000 by 2045 – nearly three times what it is now

PROPOSED ROADWAY CONFIGURATION



ULTIMATE ROADWAY CONFIGURATION



PLANNING FOR THE FUTURE

The County's plan for a two-lane roadway is expected to address existing travel needs; however, growth projections and traffic models indicate that additional capacity will be needed in the future. The 136-foot right-of-way (ROW) footprint identified for the two-lane extension will accommodate the ultimate buildout of CR 258 as a six-lane roadway, as identified in the Williamson County Long Range Transportation Plan (LRTP). This will allow the County to move forward with future phases when demand necessitates and when funding is available, without additional ROW impacts to property owners.

STATUS AND NEXT STEPS

Design is expected to be finalized in spring 2022. Right-of-way appraisals and acquisitions are underway, as well as utility coordination. Construction is expected to begin in summer 2022 and be complete in summer 2023.

MORE INFORMATION

For more information about this project, please visit

https://www.wilco.org/Departments/Infrastructure/Projects/Precinct-2/CR-258-Extension-US-183-To-Sunset-Ridge-Drive

Questions or comments may be directed by email to **roads@wilco.org** with "CR 258" in the subject line, or by phone to 512-260-4280.